Confidence in Safety – South Bruce

South Bruce Nuclear Exploration Forum 4-5 April 2023



NUCLEAR WASTE SOCIÉTÉ DE GESTION MANAGEMENT DES DÉCHETS ORGANIZATION NUCLÉAIRES

Objective of Preliminary Assessments

To develop confidence on selection of a preferred location to take into detailed site characterization

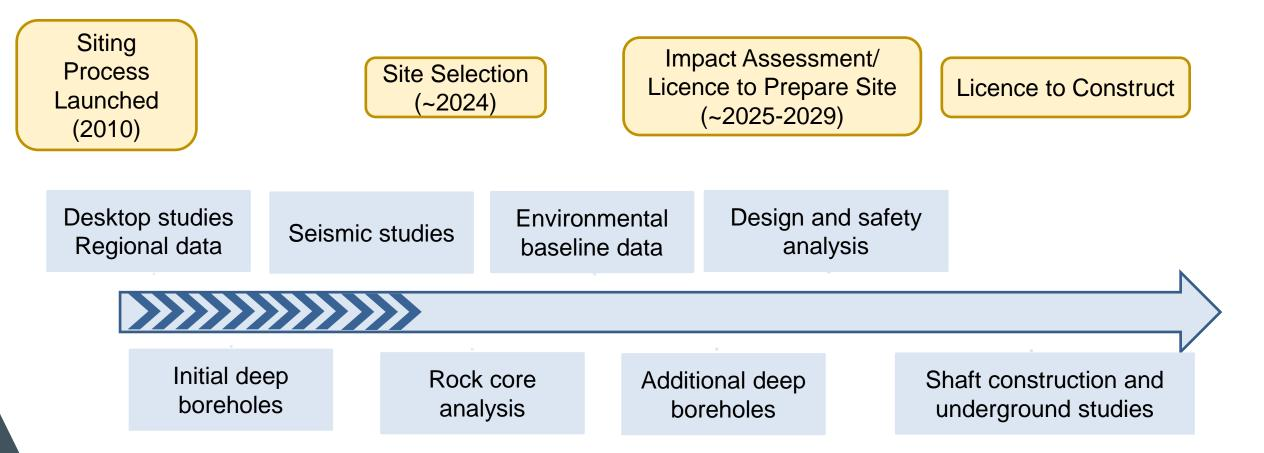
Safety	Confidence a deep geological repository can be developed with strong safety case at that location
Transportation	Confidence a safe, secure and socially acceptable transportation plan can be developed
Partnership	Confidence a strong partnership can be developed – with interested community, nearby First Nation and Métis and surrounding communities

Elements of confidence in safety

- 1. Favourable geological setting;
- 2. Stability of geological setting;
- 3. Low risk of future human intrusion into the repository;
- 4. Site is amenable to geological characterization;
- 5. Robust multiple barrier system;
- 6. Ability to safely construct and operate the repository;
- 7. Able to safely transport fuel to the site;
- 8. Facility performance will meet regulatory criteria



Building confidence in safety – a process

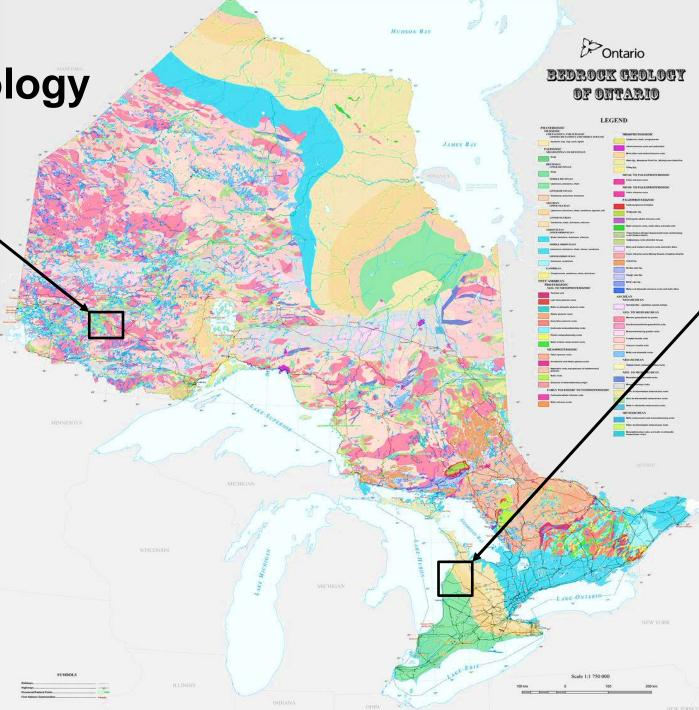


Favourable Regional Geology

Wabigoon Lake Ojibway Nation (WLON) - Ignace Area

Northwestern Ontario

>2.5 billion year old "crystalline rock"

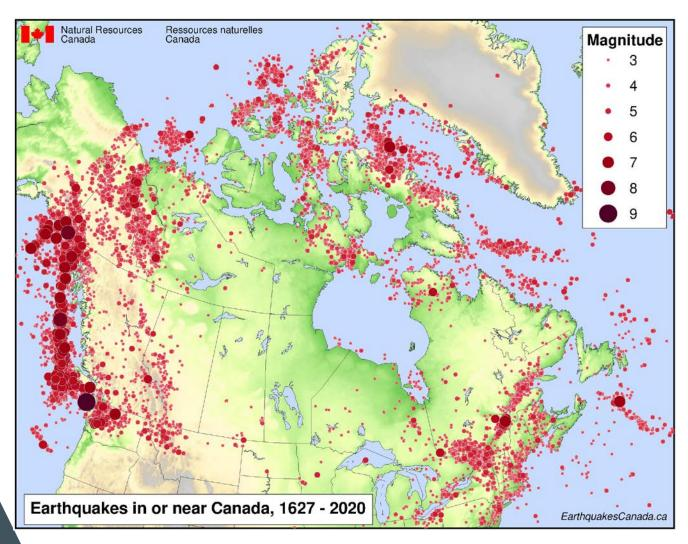


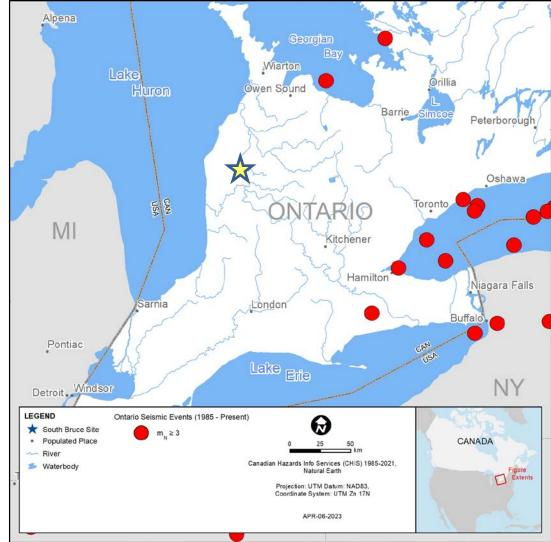
Saugeen Ojibway Nation (SON)-South Bruce Area

Southern Ontario

~ 540 to 350 million year old "sedimentary rock"

Seismically Stable Area

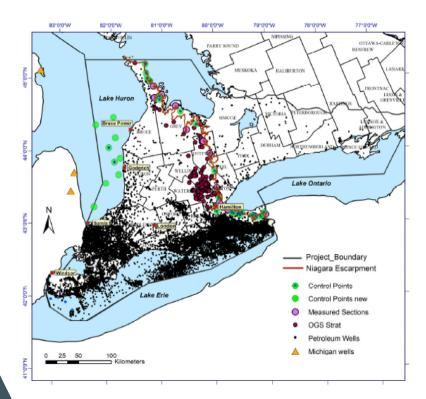


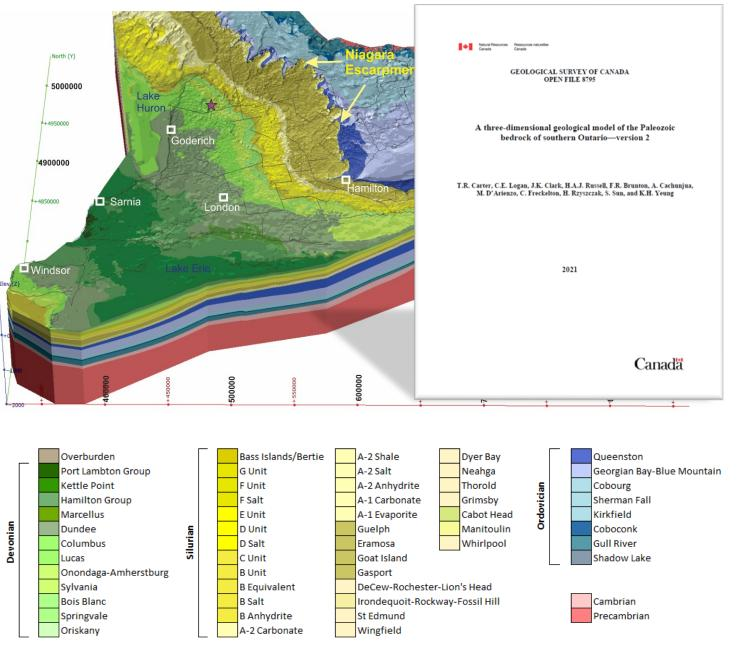


Magnitude 3+ earthquakes recorded since 1985 near the South Bruce Site

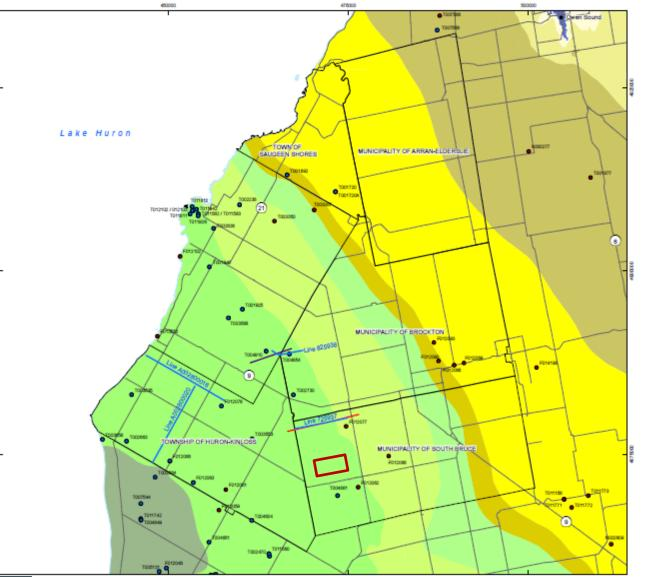
South Bruce Regional Area: Existing Borehole Data and 3D Geological Model

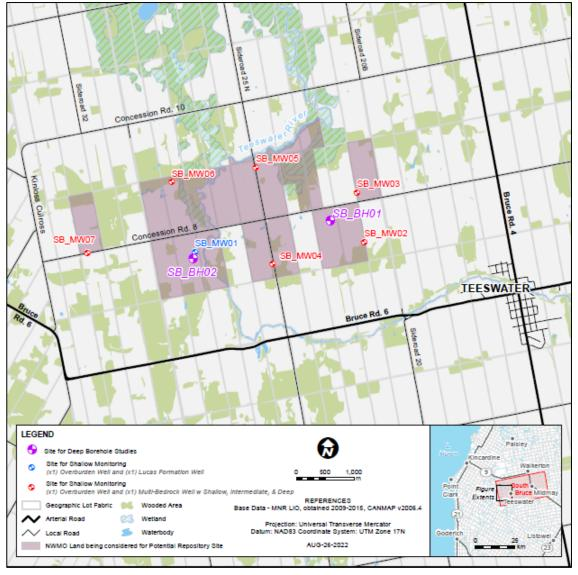
~27,000 wells with ~300,000 formation tops



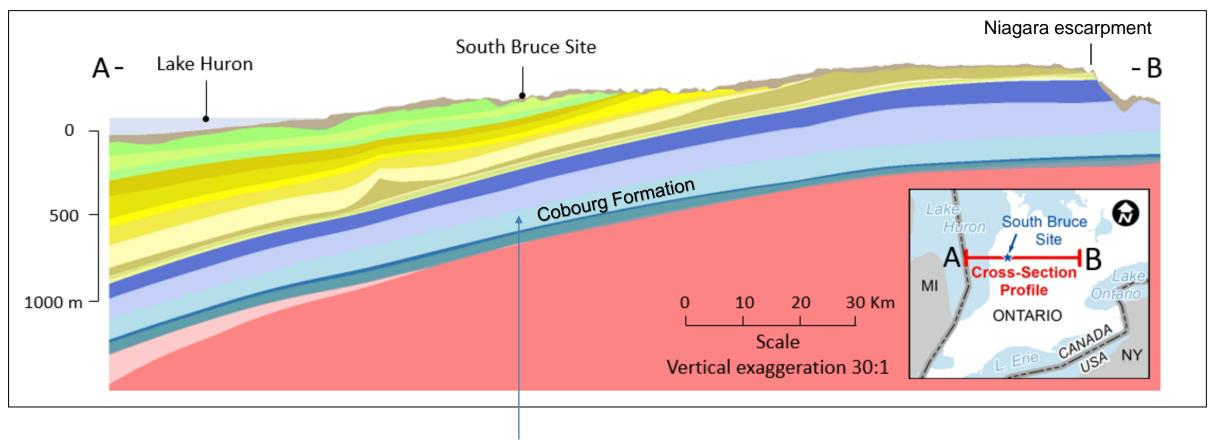


South Bruce Site





Potential Repository Location



Proposed repository location


South Bruce – Deep Borehole Drilling, Coring and Testing

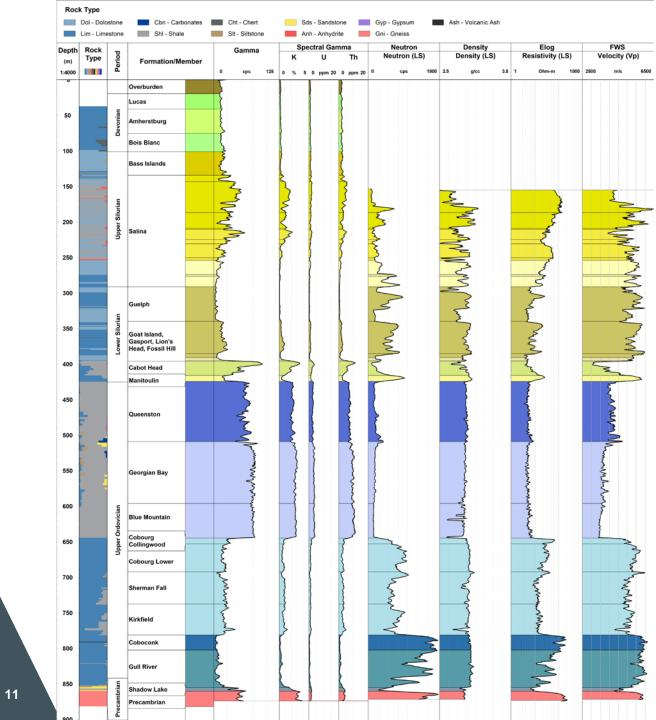
- Two vertical boreholes drilled to Precambrian Basement (~900m)
- PQ3 size borehole (122 mm drilling, 83 mm core)

Specific Objectives

- Confirm the stratigraphy of the sedimentary sequence, including confirming the depth and thickness of the Cobourg Formation
- Assess various geoscientific characteristics of the sedimentary sequence (e.g., hydraulic conductivity, fracture density, hydrogeochemistry)
- Assess and refine understanding of the presence and thickness of salt beds and the potential for hydrocarbon resources








South Bruce – Deep Borehole Drilling, Coring and Testing

Geophysical well logs – SB_BH01









(m) T 44000 1 50 50 1 100 1 150 200 1	Rock	er Silurian Dev	Formation/Mem Overburden 1 Lucas 4 Amherstburg 6 Bois Blanc 6 Bass Islands 7		JN+VN Journt / 2m 20	JN 0 count/2m 2	-	20	IFZ	FLT	rcz	Total/2m 0 mm 100	Broken JN+VN Broken and Intact JN+V
50 00 50 00 00 00 00 00 00 00 00 00 00 0		Devonian	Lucas Amherstburg Bois Blanc Bass Islands		ount / 2m 20	0 count/2m 2	-	20 -		_	-	0 mm 190	
50			Lucas Amherstburg Bois Blanc Bass Islands								-	<u></u>	\mathbf{r}
0			Amherstburg Bois Blanc Bass Islands				F					<u> </u>	\sum
0			Bois Blanc Bass Islands		-							-	5
50			Bass Islands		-		ţ.						
50		Upper Silurian		hay the hu			P.					, 	N N
200	-	Upper Silurian			-		-						
200		Upper Silurian				•							
	•	Upper Silurian					<u>-</u>						
		Upper Si			•							-	
	-	ğ			- 6	-	<u> </u>						
		_	Salina	=====			₹					-	
250					-		-						
												_	
300						5	_						
500			Guelph	je je	5	~_				_		Þ	
		rian		5	<u> </u>					_		-	
350		Lower Silurian	Goat Island,	5		-						•	
		Lowe	Gasport, Lion's Head, Fossil Hill	<u> </u>	F	-						_	
400			Cabot Head										
_			Manitoulin										
450													
			Queenston										
F													
500	_ =												
	1			8	B								
550			Georgian Bay										
r													
500		an											
		dovici	Blue Mountain		D	_							
650		Upper Ordovician	Cobourg		•								
		Upp	Collingwood										
700			Cobourg Lower		-	-							
700	=		Sherman Fall										
	3			-	-								
750	4		Kirkfield										
-	-1				-								
00	3		Coboconk										
			Gull River										
50		ecambrian	Shadow Lake	-		-					Щ		

South Bruce – Deep Borehole Drilling, Coring and Testing

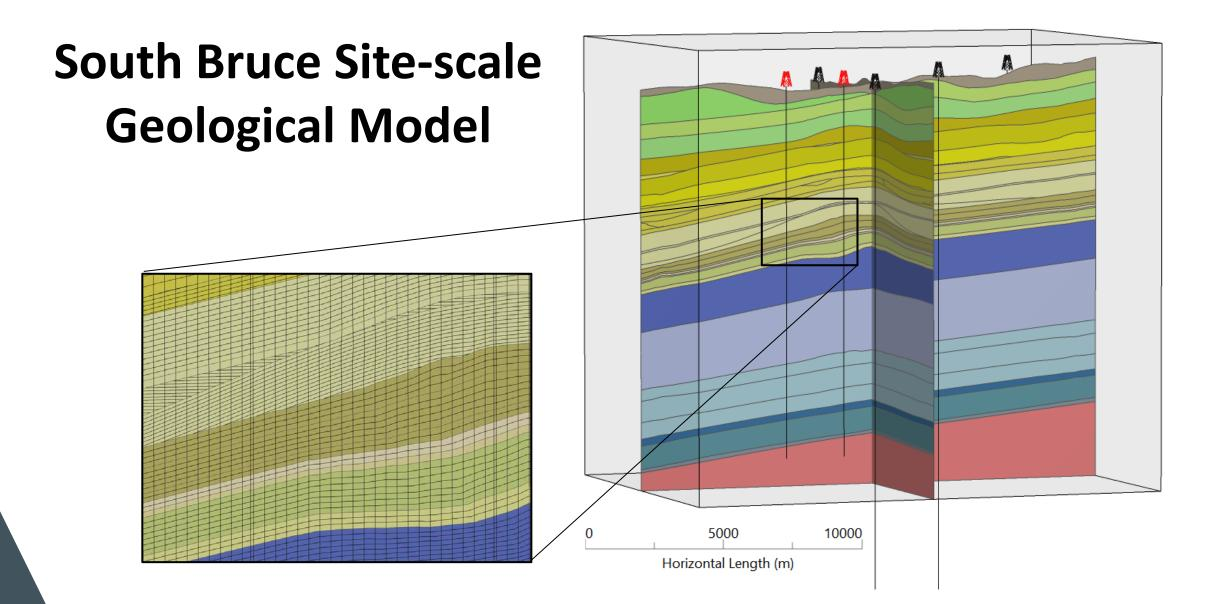
Geological Structure logs – SB_BH01

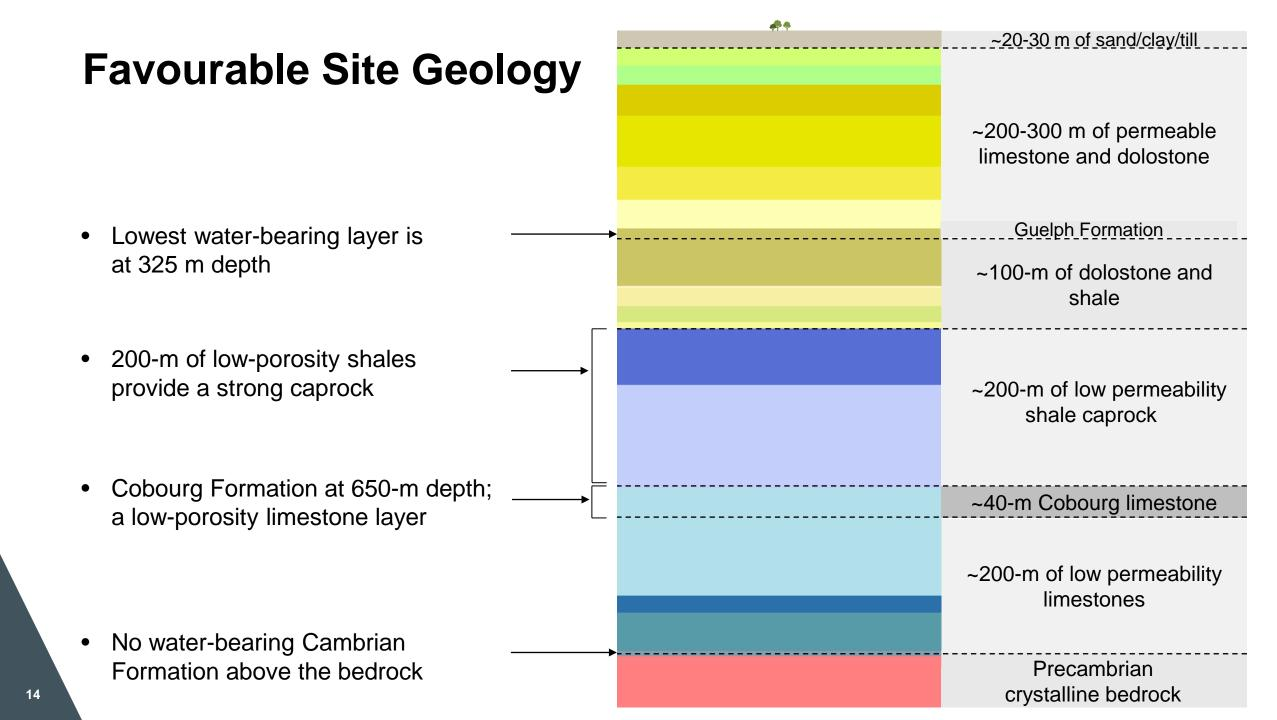













Cobourg Formation



Typical Cobourg Formation rock core samples from South Bruce site



Darlington Intake/Discharge Tunnels (under Lake Ontario)

Additional Geoscientific Studies

Shallow Groundwater Wells

- Installation of a pair of overburden and bedrock wells at seven sites
- Total of 26 monitoring intervals
- Collection of continuous pressure data and quarterly groundwater sampling

Microseismic Network Array

- Five (5) stations installed within a 50 km radius
- Able to detect magnitude and location of seismic events down to 1 ML magnitude

3D Seismic:

- Total of 14 km².
- Interpretation ongoing.



Natural Resources

Based on regional data, no economic concentrations of mineral, oil, gas, or salt resources were expected at depth

No economic occurrences observed at the South Bruce Site

No potable water below 200 m (too salty)

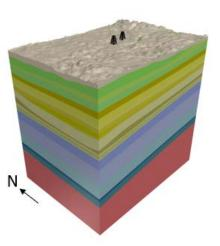


Oil and gas pools shown in color

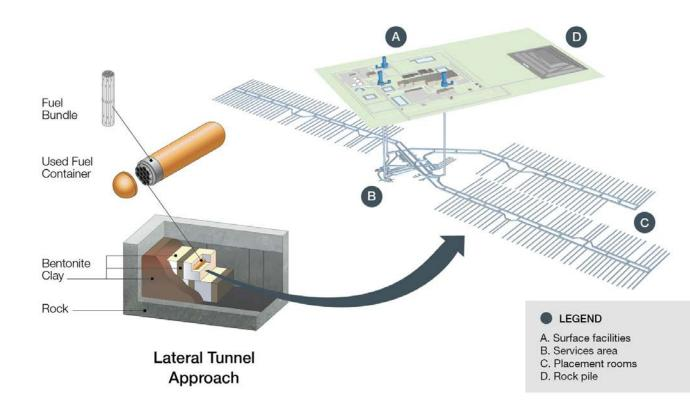
Confidence in Safety: South Bruce Site - Geology

Key Points

- The Cobourg Formation was encountered where expected, at around 650 m depth.
- No inflowing groundwater into boreholes below 325 m, consistent with very few fractures at greater depth.
- The Cobourg Formation is approximately 40 m thick, and will provide stable, virtually dry openings.
- The Cobourg Formation, and surrounding shale and limestone formations, represent an approximately 400 m thick, and laterally extensive, natural barrier.




Multiple Barrier System





1 billion year old natural copper sheet from mine in Keweenaw, Michigan

Engineering Proof Testing





Fabrication, inspection, testing

Handling and emplacement





Emplacement video on NWMO website (also <u>https://youtu.be/9GkW4tPUhcU</u>)

International Precedence

South Bruce sedimentary rock setting is broadly similar to sites selected in France and Switzerland for a used fuel / high-level waste repository.



Proposed French facility (Source: ANDRA)

Location of proposed French and Swiss facilities (Base map: Alexrk2/Wiki Commons)

Safety Assessment

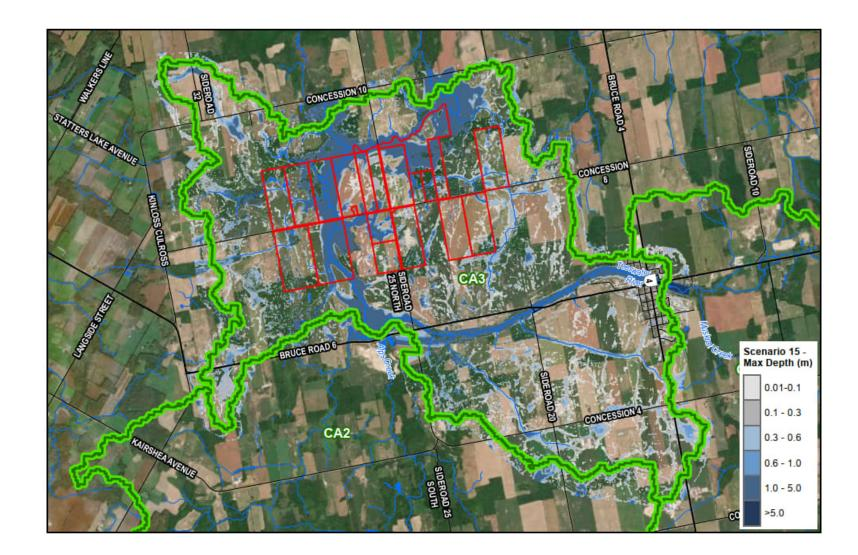
Operations

- External hazards
 - e.g. Flooding
- Internal hazards
 - e.g. Handling accidents
- Site specific safety analyses underway

Post-closure

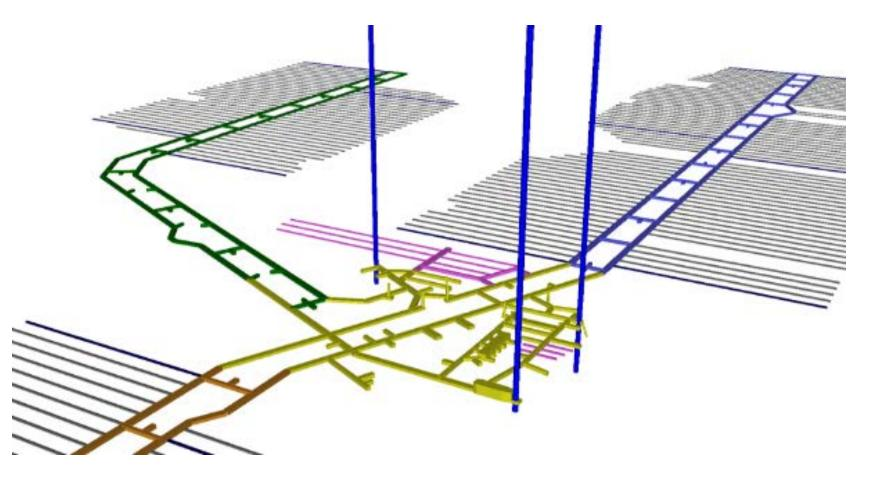
- Normal evolution scenario
- Disruptive or "what if" scenarios
- Generic safety assessment (case study) completed
- Site-scale safety analyses underway

Flood Risk Assessment – 500 Year Storm Event (174 mm in 1 day)




Site Testing and Monitoring

• DGR Plan includes testing and demonstration areas



More Work to Do

- Detailed site characterization is planned should the site be selected.
- Remaining uncertainties are less about the suitability of the rock, and more about developing a quantitative understanding of the site.
- One area that will require additional work is the high salinity in the proposed host rock.
 - Favorable indicator of long-term hydrogeochemical stability
 - Effects on the engineered systems will require additional analysis.



Future Site Work


- Additional boreholes
- Measuring conditions in boreholes
- Lab analysis/testing of samples from boreholes
- Continue shallow groundwater monitoring wells
- Continue seismicity monitoring
- Continue environmental monitoring
- Site specific analyses



One of five microseismic monitoring stations installed in area

Conclusion

Overall, based on the assessment results to date, the NWMO is confident that a deep geological repository could be constructed at the South Bruce Site in a manner that would provide safe long-term management for Canada's used nuclear fuel.



Available at www.nwmo.ca/reports

Thank you.

f 🞯 Ӯ @nwmocanada / @LaSGDN





